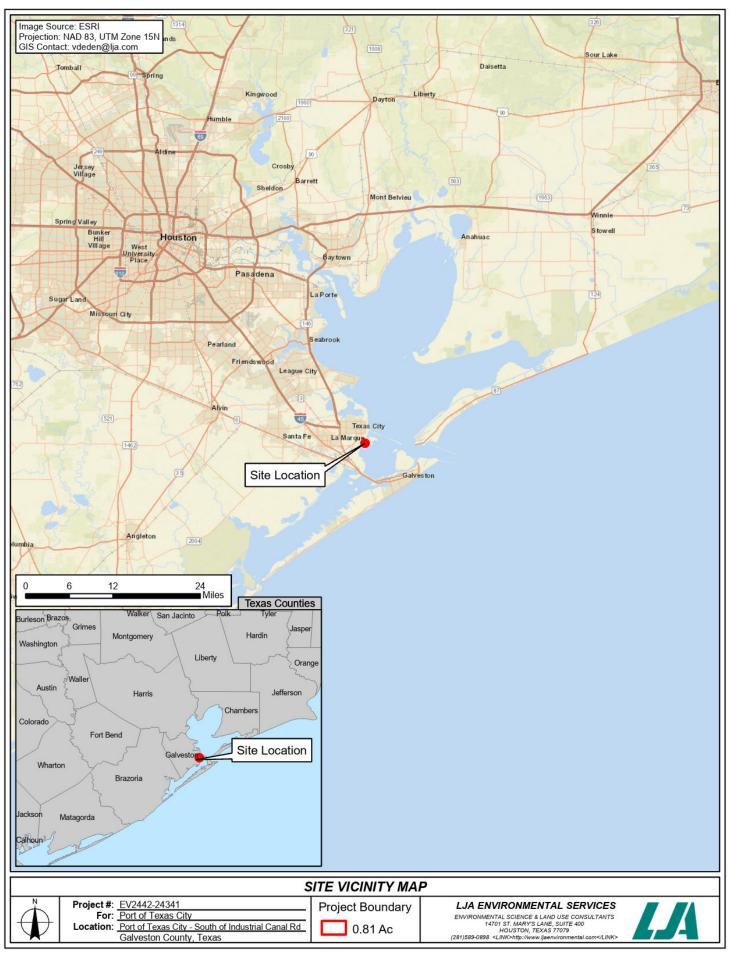
SWG-2025-00145 Texas City Terminal Railway Company Project Plans 1 of 7



Horizon Environmental Services Project Plans 2 of 7

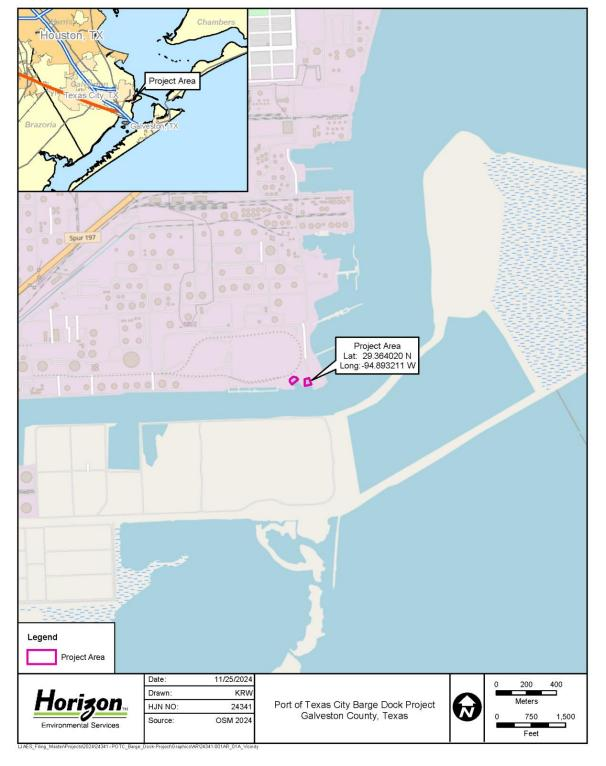


Figure 1. Vicinity Map of Project Area



Project Plans 3 of 7




Figure 3. Location of Project Area on Aerial Photograph

Texas City Terminal Railway Company	4 of 7	USACE Rcvd 27 January 2025
S: \S_tors\	RS ATERIAL AND BULKHEAD AC; 4,524 CY) SECTION 10 WATERS TO BE FILLED WITH EARTHEN MATERIAL AND BULKHEAD (13,190 SQFT; 0.30 AC; 3,908 CY)	BULKHEAD TO BE INSTALLED ABOVE OHWM
PROP BERTHING PILING LAT 29.3 LONG PROP BERTHING PILING LAT 29.363904 LONG -94.894371	PROP MOORING PILING	HAT 29.363945 LONG -94.892714 HAT HAT BULKHEAD AUTHORIZED UNDER EXIST USACE SWG-2013-00042
HIGH TIDE LINE	LAT 29.363696 LONG -94.893593 PROP MONOPILE LAT 29.363729 LONG -94.893340 RS - FILLED (0.55 AC; 8,428 CY)	D. LAT 29.363835 LONG -94.893034
	PROPOSED BU PLAN VI	
SCALE (Feet) LOCATION: Pe	Image: Ward of Texas City Jan. 13, 2025 by MBoker   Image: Ward of Texas City Jan. 13, 2025 by MBoker   Image: Ward of Texas City - south of Industrial Canal Road Jan. 13, 2025 by MBoker   Image: Ward of Texas City - south of Industrial Canal Road Jan. 13, 2025 by MBoker   Image: Ward of Texas City - south of Industrial Canal Road Jan. 13, 2025 by MBoker   Image: Ward of Texas City - south of Industrial Canal Road Jan. 13, 2025 by MBoker	LJA ENVIRONMENTAL SERVICES ENVIRONMENTAL SCIENCE & LAND USE CONSULTANTS 14701 ST. MARY'S LANE, SUITE 400 HOUSTON, TX 77079 PHONE (281) 589–0898 http://www.bergoliver.com

Project Plans

SWG-2025-00145

